ASEM LLL HUB CONFERENCE: LIFELONG LEARNING AND RESILIENCE IN DISASTER MANAGEMENT ASIAN AND EUROPEAN PERSPECTIVES 8-10 NOVEMBER 2016, HO CHI MINH CITY, VIETNAM



### Restoring Heritage Developing Disaster Risk Management Plan to Conserve the Outstanding Universal Value of the Historic City of Ayutthaya, Thailand

Hatthaya Siriphatthanakun

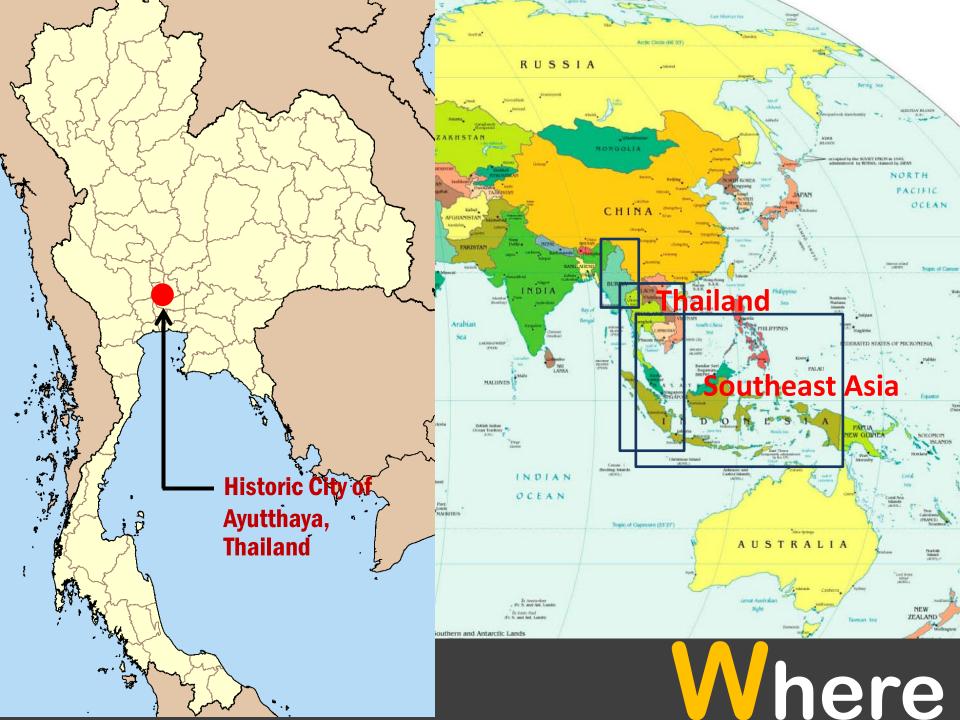
Southeast Asian Ministers of Education Organisation (SEAMEO) Regional Centre for Archaeology and Fine Arts (SPAFA)

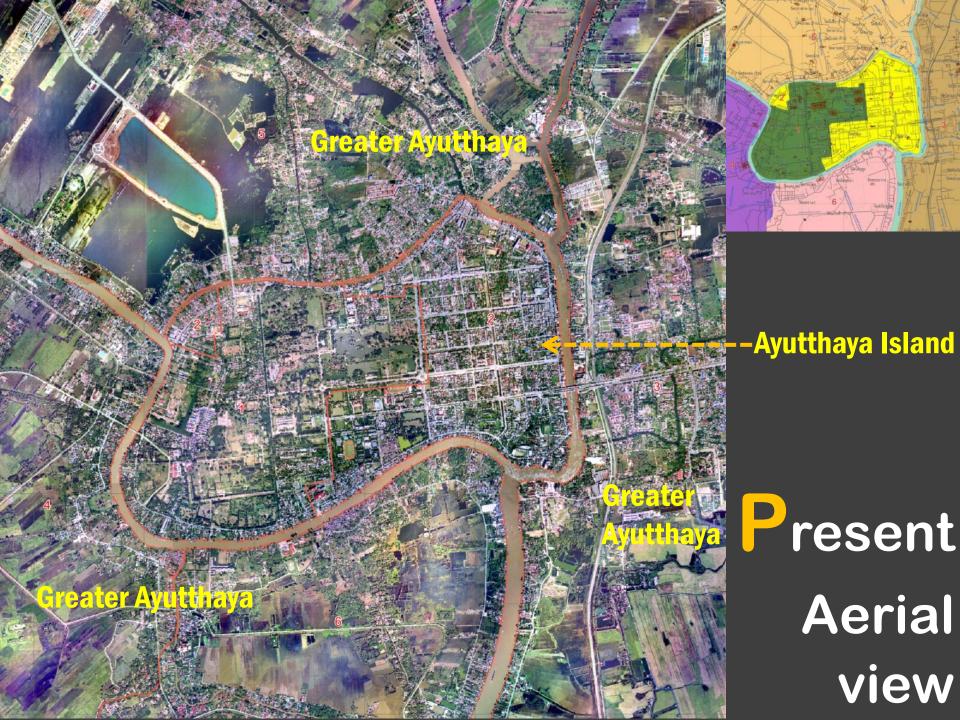


## Outline

- I. Historic City of Ayutthaya and the 2011 flood
- II. Developing disaster risk management for cultural heritage
- III. Engaging partners, stakeholders and local communities through capacity building activities in order to advance the understanding in disaster risk management for cultural heritage.
- VI. Lesson learnt

## I. Introduction













## October 2011






















### II. Disaster Risk Management Plan

Damage Assessment by International Experts and professional associations Various international assistance on restoration projects

FAD+UNESCO to study flood risk assessment

2011 Flood Damage Assessment by FAD and Volunteers

**≥** 

Short-term measure Salvages, Cleaning, Stabilisation

Long term measure

Island

**DRM Plan for Ayutthaya** 

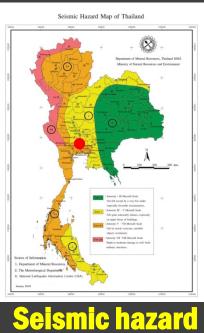
Capacity building workshop for FAD Staff Sharing knowledge on WH conservation principle and Disaster risk management for cultural heritage Community based Risk Assessment Engaging local communities into the planning process


FAD to develop Disaster Risk Management Plan for the Historic City of Ayutthaya Mitigation measures included into Master Plan to be approved by the Cabinet and implemented

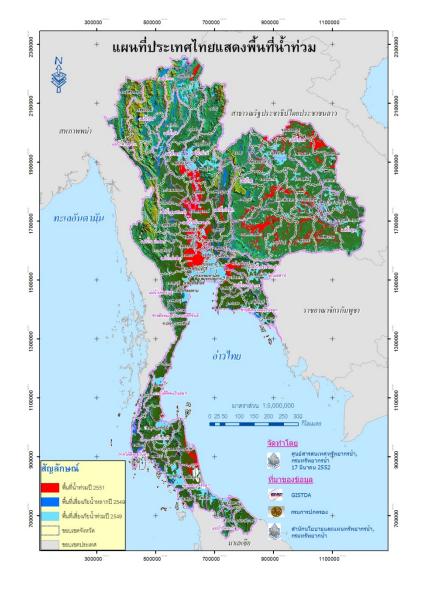
Overview of Developing DRM Plan



**Active Faults** 








### Flood risk map azard Maps

## What to be conserved ?

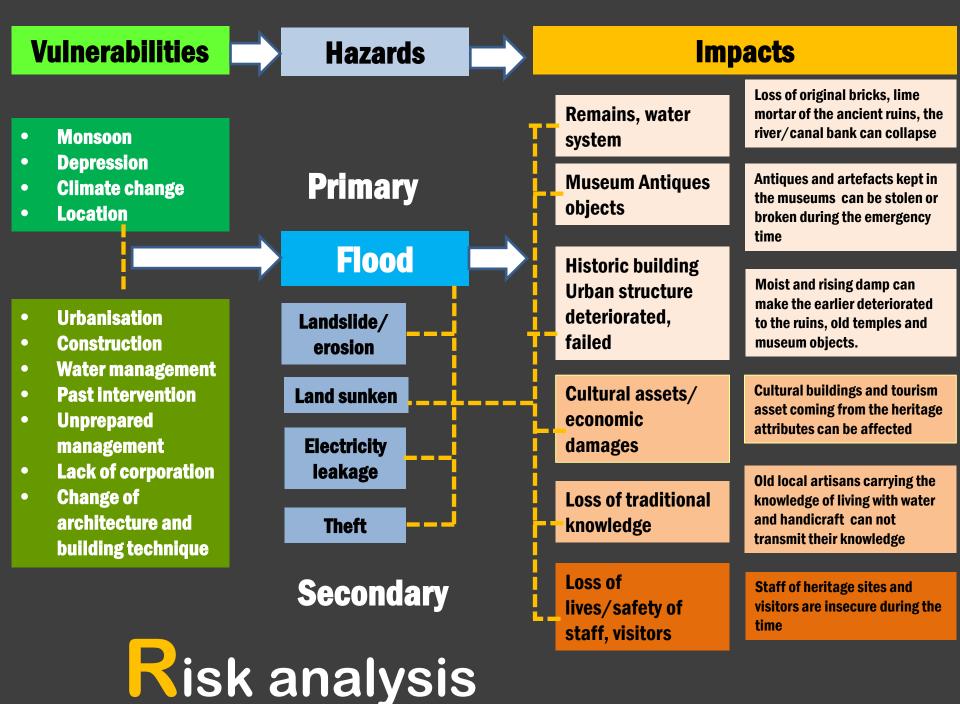


Well-known from contemporary sources and maps, Ayutthaya was laid out according to a **systematic and rigid city planning grid, consisting of roads, canals, and moats around all the principal structures.** The scheme took maximum advantage of the city's position in the midst of three rivers and had a **hydraulic system for water management which was technologically extremely advanced and unique in the world**.

## Statement of Outstanding Universal Value

### Values assessment

Significance	Attributes	Contribution of Attribute to Significance of Property
The world's largest and most cosmopolitan urban areas and a center of global diplomacy and commerce	<ol> <li>Location-an island surrounded by 3 rivers connecting the city to the sea</li> <li>Extensive archaeological site the remains of tall <i>prang</i> and Buddhist monasteries</li> </ol>	1.Very high (Urban Heritage) 2.Very high (Archaeology Heritage)
Water management which was technologically extremely advanced and unique in the world.	1.Systematic and rigid city planning grid, consisting of roads, canals, and moats around all the principal structures	1.Very high (Urban Heritage)
Ingenuity and the creativity of the Ayutthaya civilization as well as its ability to assimilate a multitude of foreign influences	<ul><li>1.The surviving art in the architectural ruins.</li><li>2.The large palaces and the Buddhist monasteries</li></ul>	<ul><li>1.Very high</li><li>(Architecture/Intangible</li><li>Heritage)</li><li>2.Very high (Architecture</li><li>/Intangible Heritage)</li></ul>
Emulation the perfection of the mythical city of Ayodhaya	1.Pattern of urban replication is in keeping with the urban planning concept (Bangkok)	1.Very high (Urban Heritage)



	<b>Vulnerabilities</b>	Mitigation measures	
	Monsoon Depression Climate change Location	Policy and Guidelines at Site and Buffer Levels	<ol> <li>Local building code should be addressed the flood protection architectural design</li> <li>Study the areas impacted by flood within the Historic City of Ayutthaya and proposed polder system with various alternatives of the polders</li> <li>Regulate architectural design guideline that meets the flooding area condition</li> <li>Control flood protection barriers or structures</li> <li>Identify areas controlled for canal encroachment and flood detention area</li> <li>Review the urban planning to identify the retention areas around Ayutthaya Island.</li> <li>Strengthen law enforcement</li> <li>Strengthen collaboration among government agencies.</li> </ol>
✓ ✓ Flood	Past intervention/ conservation treatment Change of architectural style and building technique		
	Urbanisation in the historic city and Industrallisation around /less flood plains and water flow channel		
	Construction of hihger embankment and retaining wall along the river/increase water amount to lower area Water management of the dams relating the area	Planning measures at Site and Buffer Levels	<ol> <li>Review Land use</li> <li>Transportation improvement</li> <li>Infrastructure and services improvement i.e. sewage, drainage</li> </ol>
	Unprepared management for disasters Lack of integrated		
	corporation when disaster happened	<b>Witigation measures</b>	

-

-

	<b>Vulnerabilities</b>	Mitigation measures	
	Monsoon Depression Climate change Location	Technical Measures within Site (at area or attribute level)	<ol> <li>Scientific research / compilation/evaluation on appropriate techniques i.e. Intensive archaeological survey and scientific study for the ancient canal system</li> <li>Conduct water system restoration and retention</li> </ol>
<b>Elood</b>	Past intervention/ conservation treatment Change of architectural style and building technique	areas within the Island 3. Put in place temporary island 4. Enhance landscape for	areas within the Island 3. Put in place temporary water barrier around the island 4. Enhance landscape for flood protection
	Urbanisation in the historic city and Industrallisation around /less flood plains and water flow channel		<ol> <li>Consolidation of ancient monuments</li> <li>Ayutthaya city wall restoration to be part of water barrier</li> <li>Adapt temple wall to protect local flood</li> <li>Regular capacity building for staff</li> </ol>
	Construction of hihger embankment and retaining wall along the river/ increase water amount to lower area Water management of the dams relating the area Unprepared management	Maintenance and Monitoring Procedures at Sites, Area and Attribute levels	<ol> <li>Always cleaning the drainage system</li> <li>Flushing the canal system</li> <li>Depending on condition-3m</li> <li>Monitoring and checking monuments</li> <li>Maintenance flood protection system/temporary flood barriers/equipment/pumping machines(กรม ศิลปากร)+station (เทศบาล)</li> </ol>
	for disasters Lack of integrated corporation when disaster happened		

## III. Capacity-building activities

#### Background

Long term measure to protect this WH property Conservation model for other heritage sites 5-day workshop at Ayutthaya World Heritage property

#### Target

Bangkok office - Conservation architects/engineers - inventory's staff

- World Heritage Sites (4 historical parks and Ban Chiang National Museum) - managers
  - Archaeologists
  - Technicians

#### **Expected Outcome**

DRM to be implemented at other heritage sites

Capacity-building workshop





### **Participatory Flood Risk Assessment: activities**

- 1. Meetings with partners:
  - UNESCO
  - Fine Arts Department
  - Department of Public Works and Town and Country Planning
  - Ayutthaya municipality (Social Welfare Division)
- Two workshops with 5-7 representatives from 30 of 33 communities/ Group mapping and group interviews with communities' representatives
- **3.** Individual questionnaires Source : UNESCO-IHE and UNESCO Bangkok (2015). Flood Risk Assessment Study for the Historic City of Ayutthaya, Thailand

## Community-based risk assessment

### **Stakeholders identification**



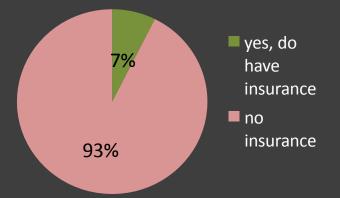




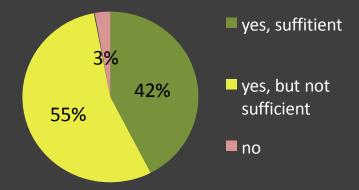


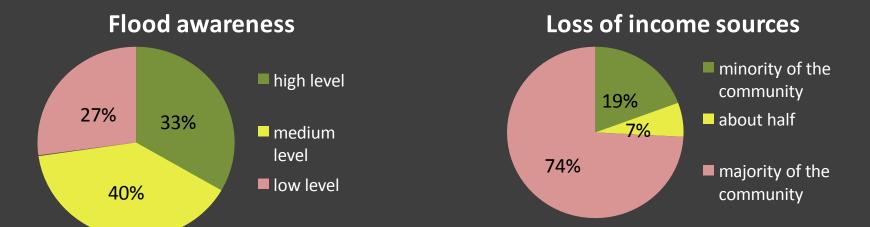
## **Vulnerability: social dimension**

#### **Property insurance**

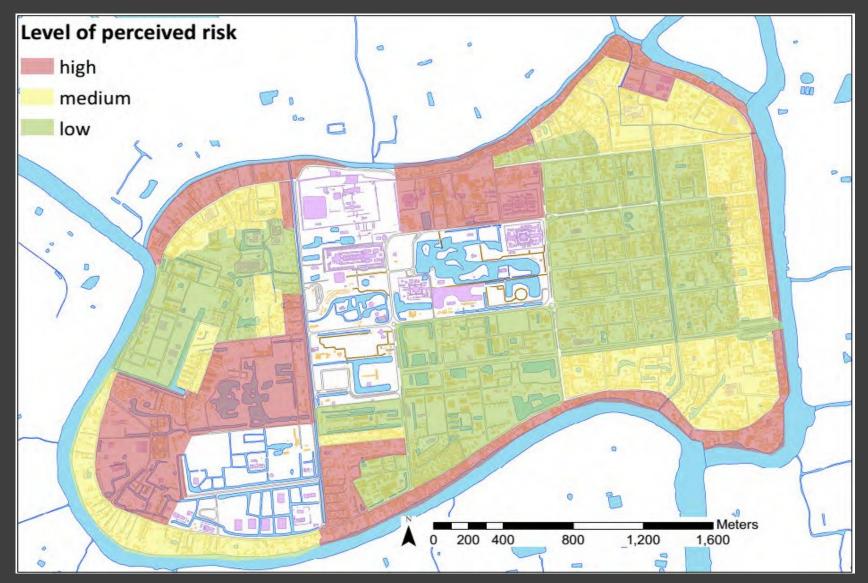


#### Support from authorities





## **Risk perception**



## **IV. Lessons learnt**

### **Culture – Disaster Management : Human lives come**




# Heritage to be protected while it can also help i.e. shelters, knowledge



# Local communities play a major role when dealing with their areas





Making heritage city sustainable and resilient is a new dimension for conservation to response Global agenda

#### Capacity building/ learning activities are strongly needed

SEAMEO-SPAFA Consultative Meeting Developing Capacity-Building Disaster Risk Management for Southea Cultural Heritage

Asian

## Thank you for your attention

## KHOB KHUN KHA